

TRANSFORMATIVE JOURNEY TO PUBLIC SAFETY ADMINISTRATIVE AUTHORITY



2024 TOP ACHIEVEMENTS

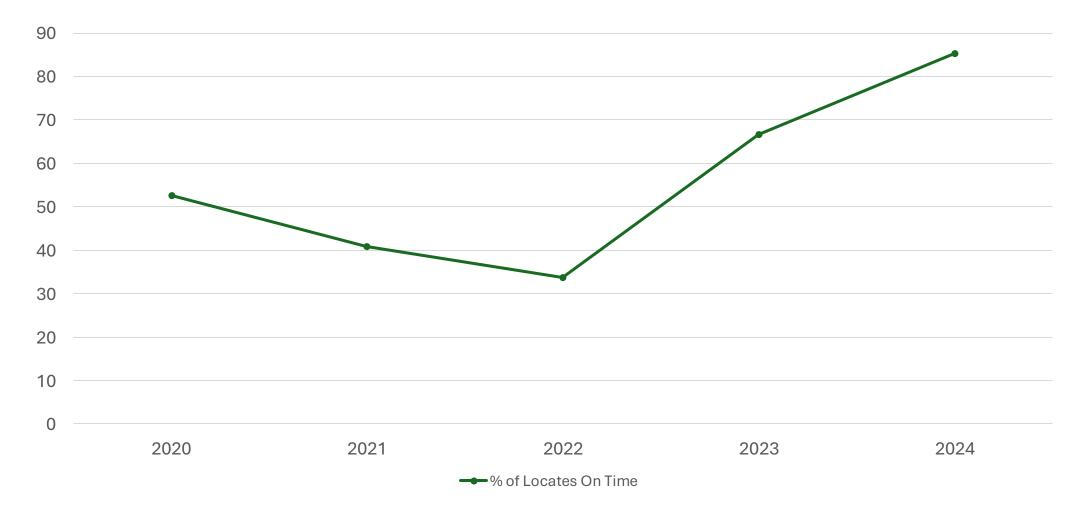


Stronger Stakeholder Engagement with our Inaugural Conference and Trade Show





% OF LOCATES ON TIME



Locate number exclusions: The report excludes data for Planning, Sewer Lateral, Emergency, Cancel Requests, Test and Void Requests, DL Request requests

SAFETY PROMOTION

CLICK

OntarioOneCall.ca

BEFORE

YOU DIG

PLANNING A

you're gonna wanna get buried cables

PLANNING A

GARDEN?

0

0.4

×

Waster Fart

GE

DIRTE

required location through an degrand location prior

PLANNING A

Due Com

A Q 0

FENCE?

0

PLANTING A PLANTING A TREE?

OntarioOneCall.ca

ONTARIO

OntarioOneCall.ca

500

1

CLICK

OntarioOneCall.ca

YOUDIG

SNEARIS

2024 Campaign had over 180,000,000 impressions





WHY IS OUR STRATEGIC PLAN IMPORTANT TO YOU





NEW PURPOSE, MISSION & VISION



Protecting Ontario by enabling safe digging

We regulate an efficient locate system, foster industry wide collaboration, and promote safe, timely excavation across Ontario



MISSION

Recognized as the trusted authority for facilitating safe and timely excavation











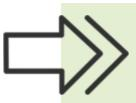
INNOVATIVE



OUR STRATEGIC GOALS



Reduce Damages to Underground Infrastructure



Continuous Improvement In Locate Timelines

%

Increase the Effectiveness & Quality of the Locate Request Process

Increase Operational Efficiency & Build an Innovative Workforce



WHAT DOES SUCCESS MEAN

Reduce Damages to Underground Infrastructure



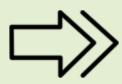
SUCCESS MEANS:

Consistent Reporting of Damages

Year-Over-Year Reduction in Damages

Increase in Awareness Building Activities

Continuous Improvement In Locate Timelines



SUCCESS MEANS:

Reduced Late Locate Rates

Less Prolonged Locate Delivery Delays

Enhanced Education and Training Increase the Effectiveness & Quality of the Locate Request Process



SUCCESS MEANS:

Higher Satisfaction Rates

Increase in Web Request Rates + Decrease in Time Per Request

More Accurate Locates

Increase Operational Efficiency & Build an Innovative Workforce



SUCCESS MEANS:

Developing Our Talent

Leveraging Technology

Continuous Improvements



STRATEGIC IMPERATIVES & INITIATIVES

Establish our role as a regulator

Legislative Framework

Stakeholder Engagement

Brand Strategy

Awareness Campaign

Education and Training



Enhance

operations &

capabilities

Unified Mapping Strategy



Build Financial Sustainability

Business Model Review

New Business Model

Evolve our workforce

Culture & Values

Change Management

Improve Resource Capabilities



STRATEGIC FRAMEWORK

PURPOSE	Protecting Ontario by enabling safe digging							
VISION	Recognized as the trusted authority for facilitating safe and timely excavation							
MISSION	We regulate an efficient locate system, foster industry wide collaboration, and promote safe and timely excavation across Ontario							
VALUES	INCLUSIVE	С	COLLABORATIVE INTE		EGRITY	CARING		INNOVATIVE
STRATEGIC GOALS	Reduce Damages to Underground Infrastructure		Continuous Improvement In Locate Timeliness		Increase the Effectiveness & Quality of the Locate Request Process		Increase Operational Efficiency & Build an Innovative Workforce	
IMPERATIVES	Establish Our Role as a Regulator		Enhance Our Operations & Capabilities		Build Financial Sustainability		Evolve Our Workforce	

2025 KEY INITIATIVES

Mapping Strategy

Creating a digital map of all underground infrastructure for planning and safe excavation purposes. Business Model Redesign

Creating a fair revenue model that supports OOC's transition to a public safety administrative authority. Legislative Renewal

Creating a new legislative framework that empowers and clarifies OOC's role and supports the transition to public safety administrative authority.



CONCLUSION

Ontario's infrastructure projects are ambitious – but construction delays are costly. OOC can be the solution to move projects faster while prioritizing public safety by:

- Boosting Locate Performance: collaborating with the industry to speed up locate processes, reduce wait times, and ensure safe excavation.
- Empowering Project Planning: helping unite all players to enable seamless excavation coordination while minimizing risks to public safety.
- Building a Digital Map: mapping underground infrastructure to prevent conflicts and streamline construction.
- Delivering Innovative Solutions: leveraging deep learning of industry challenges to develop creative solutions like the Dedicated Locator Model, which enhances safety and efficiency.

No other government authority has this capability. OOC is uniquely positioned to make these fundamental and critical improvements happen.

and the second s



THANK YOU!

an lar was a long to the second to the secon